


# Castleton, VT

## DEC Stormwater Infrastructure Mapping Project Map #2

This map shows the connectedness of the stormwater infrastructure for Castleton, VT and was compiled from various sources including Town plans, WWMD plans, Stormwater permit plans, municipal member knowledge, field data, and a mapping grade GPS.

This map is for illustrative purposes only. The accuracy of the data layers shown on this map are limited by the accuracy of the source materials and field data collection. No warranty as to the accuracy or the usefulness of the data is expressed or implied. It is meant to be used as a planning level tool only.

#### Legend

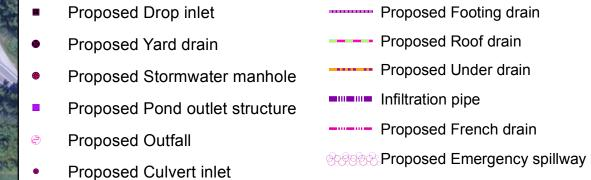


- Yard drain
- CB tied to sanitary sewer
- Junction Box
- Stormwater Manhole
- Outfall

Proposed Catchbasin

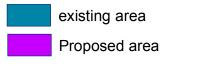
Proposed Dry well

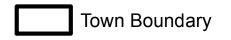
## Proposed Storm point and line



## Proposed Culvert outlet

### Stormwater areas





Unknown Point

Information Point

Proposed Storm line

→ Proposed Swale

Creator: David Ainley, Jim Pease
DEC - WMD - Ecosystem Restoration Section
Plotted Date: 4/22/2013
Data Sources: VTRANS Roads data, VT Hydrography
data set, DEC Stormwater database
Imagery Source: Bing Aerial

